
## WisDOT Project ID 1090-35-00 / 1090-35-70 Existing Bridge B-67-296 – IH 43 NB over CTH I (Beloit Rd)

**Photos of Existing Conditions** 




East elevation, looking west. Photo from WisDOT inspection report.



Overview of top of deck, looking east. Photo from WisDOT inspection report.

## WisDOT Project ID 1090-35-00 / 1090-35-70 Existing Bridge B-67-296 – IH 43 NB over CTH I (Beloit Rd)

**Photos of Existing Conditions** 



East Abutment & Wing Wall. Photo from WisDOT inspection report.




East Rail. Taken from Google Earth.

## WisDOT Project ID 1090-35-00 / 1090-35-70 Existing Bridge B-67-296 – IH 43 NB over CTH I (Beloit Rd)

**Photos of Existing Conditions** 



South approach, looking north and west side of deck. Taken on Google Earth.



South side wearing surface, looking south west. Taken on Google Earth.