
STATE OF WISCONSIN WISCONSIN DEPARTMENT OF TRANSPORTATION TOWN PLAT RECORD



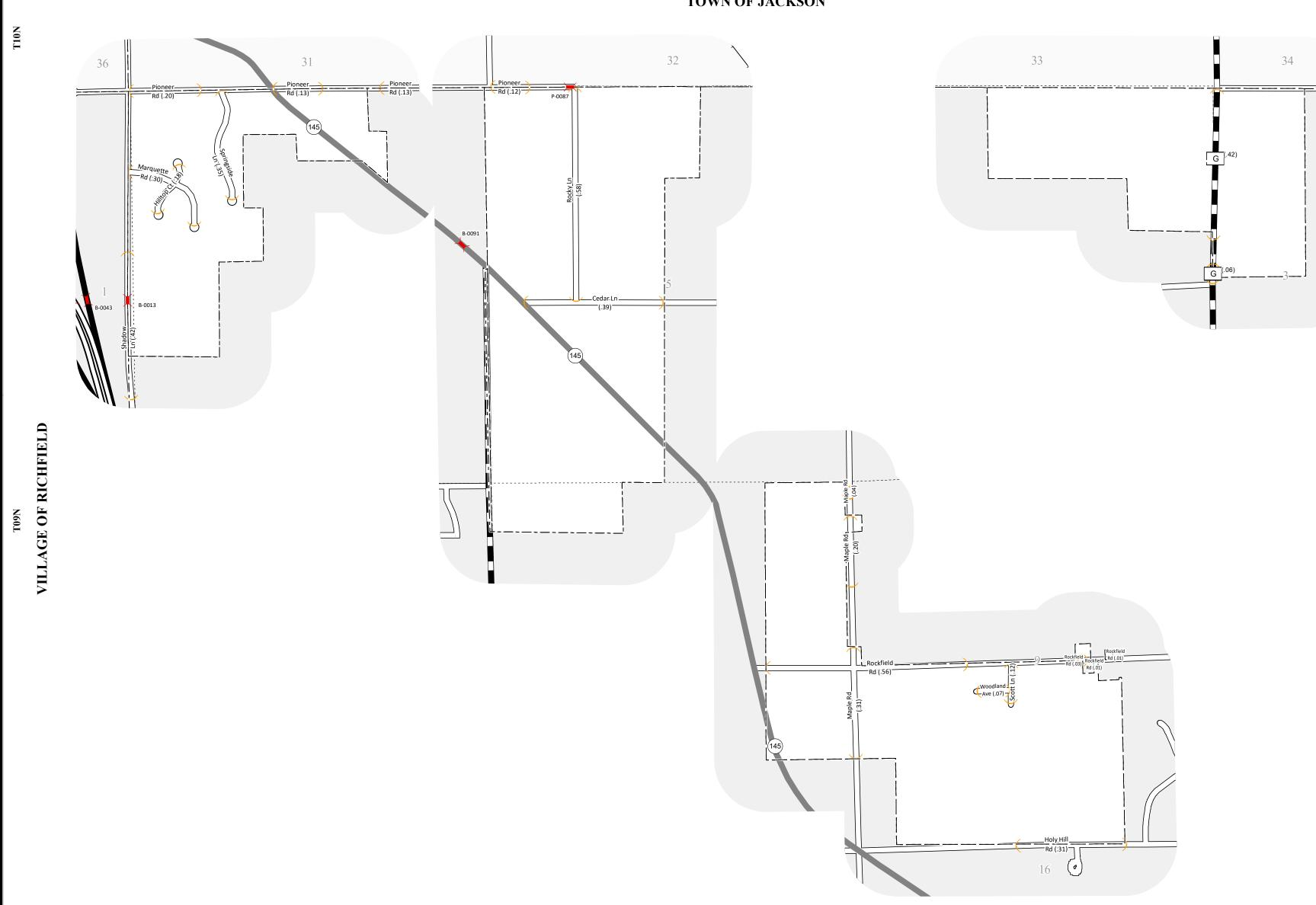
COUNTY COUNTY OTHER **TRUNKS** ROADS 00.00

R20E

TOWN OF **GERMANTOWN COUNTY: WASHINGTON**

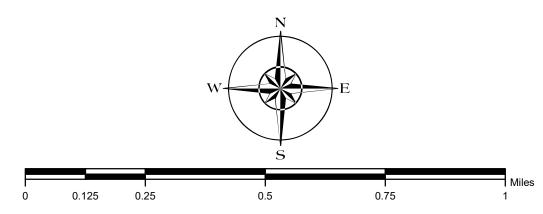
- (1) THIS DATA REPRESENTS THE LAST CERTIFIED MILEAGE AS CORRECTED BY WISDOT WHICH MAY HAVE BEEN USED FOR PAST TRANSPORTATION AIDS.
- (2) THE TOWN CHAIRMAN OR CITY/VILLAGE CLERK IS TO FILL IN THE MILEAGE TO BE CERTIFIED AS OPEN TO THE PUBLIC AS OF THE FOLLOWING JANUARY, INCLUDING THE NEW CHANGES THAT ARE MADE ON THE PLAT.
- (3) THIS DATA REPRESENTS MILEAGE ADJUSTMENTS MADE BY WISDOT DUE TO FIELD VERIFICATION, INVENTORY, ANNEXATION, ETC. TRANSPORTATION AID PAYMENTS MAY BE MADE BASED ON THIS FIGURE.

TOWN OF JACKSON



VILLAGE OF GERMANTOWN

R20E



The information contained on this map was created for the official use of the Wisconsin Department of Transportation (WisDOT). Any other use while not prohibited, is the sole responsibility of the user. WisDOT expressly disclaims all liability regarding fitness of use of the information for other than official WisDOT business.

Railroad

State Trunk

R19E

□■□■ County Trunk Highway

Local Road

US Highway

Interstate Highway

PLSS Border

Annexation

Litigation

Route Identifier

Bridge

Annexation Creating Town Island

LEGEND:

R19E

VILLAGE OF GE