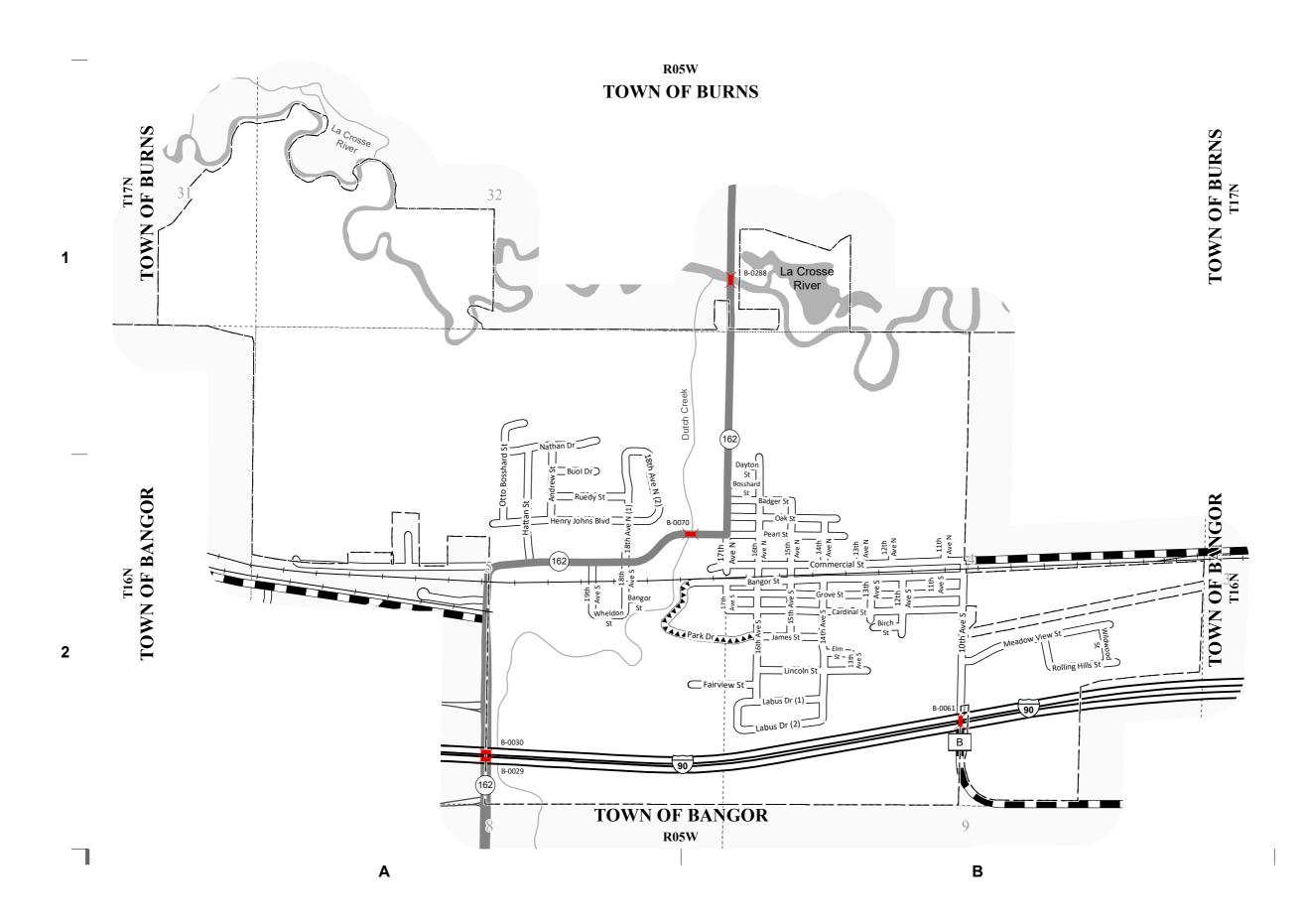
## STATE OF WISCONSIN WISCONSIN DEPARTMENT OF TRANSPORTATION

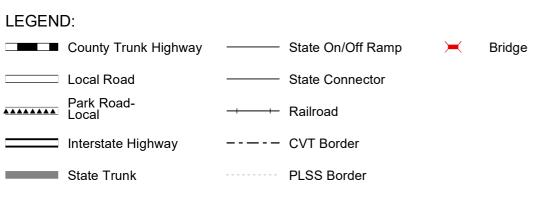
	DATE	MILEAGE FOR LOCAL ROADS/STREETS		LOCAL ROADS/STREETS  Certified in accordance with sec. 86.30 Wis. stat.
(1)	4-1-21	9.14		
(2)	1-1-22		Name:	Title:
(3)	4-1-22		Signature:	Date:

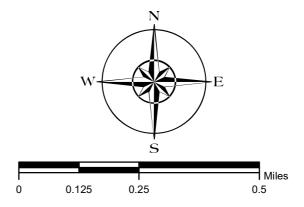
## VILLAGE OF BANGOR COUNTY: LA CROSSE

- (1) THIS DATA REPRESENTS THE LAST CERTIFIED MILEAGE AS CORRECTED BY WISDOT WHICH MAY HAVE BEEN USED FOR PAST TRANSPORTATION AIDS.
- (2) THE TOWN CHAIRMAN OR CITY/VILLAGE CLERK IS TO FILL IN THE MILEAGE TO BE CERTIFIED AS OPEN TO THE PUBLIC AS OF THE FOLLOWING JANUARY, INCLUDING THE NEW CHANGES THAT ARE MADE ON THE PLAT.
- (3) THIS DATA REPRESENTS MILEAGE ADJUSTMENTS MADE BY WISDOT DUE TO FIELD VERIFICATION, INVENTORY, ANNEXATION, ETC. TRANSPORTATION AID PAYMENTS MAY BE MADE BASED ON THIS FIGURE.

MILEAGE FOR	MILEAGE FOR
COUNTY	COUNTY
	OTHER
TRUNKS	ROADS
0.10	00.00







The information contained on this map was created for the official use of the Wisconsin Department of Transportation (WisDOT). Any other use while not prohibited, is the sole responsibility of the user. WisDOT expressly disclaims all liability regarding fitness of use of the information for other than official WisDOT business.